


Division of Water Resources Budget and Policy Updates NC Beach, Inlet, and Waterway Association

November 18, 2024 *Kevin Hart, Division of Water Resources*



Budget and Policy Updates

- Navigation
- DMMP
- Nourishment
- Rules





Any navigation project that involves channels/waterways in state coastal waters or waters of the state located within lakes



- 75% State / 25% Local
- Tier 1 DOT maintained– 100% State
- Tier Designation Department of Commerce annual ranking of economic well-being

Sources of Revenue

- 50% of each 1 year and 3-year boat certificate fee
- \$10 of each new or transfer of boat title fee
- 1% of the fuel excise tax on motor fuel
- General Assembly Plus-Ups



Project Types:

Federal Projects

Projects

Funding provided to USACE under a Memorandum of Agreement (MOA)

- There are 24 Federally authorized navigation projects in North Carolina, 22 shallow draft projects (<16 feet depth) and 2 deep draft projects (>16 feet depth)
- Match requirement is 75% State/25% non-State
- Funds provided prior to the work being started.

- State Funds used as match are from Shallow Draft Navigation Channel Dredging and Aquatic Weed Fund
- Dredging of non-federally authorized navigation channels/waterways
- Non-Federal • Municipalities provide match under grant contracts. Funds distributed to the grantee on a reimbursement basis from the Fund.



➢MOA signed November 14, 2013 between Corps & NCDENR (NCDEQ)

- Allows State and Local Governments to contribute funds to the Corps for maintenance dredging of SDNCs (\$4.0M annual cap, 4 year expiration)
- In 2013, the NCGA established the "Shallow Draft Navigation Channel Dredging and Lake Maintenance Fund" (SL 2013-360) as the State funding stream in support of the MOA.
- In 2016, § 143-215.73F. "Shallow Draft Navigation Channel Dredging and Aquatic Weed Fund"
- ➢On July 16, 2016 Amendment to MOA finalized
 - Annual cap is \$12 million (Federal FY)
 - Agreement ends in 2026



Department of Environmental Quality

Long Term MOA for Maintenance Dredging of Federally Authorized Shallow Draft Navigation Channels in NC

Contributions using Long-Term MOA:

- FY 2019-2020 \$6,521,022 (5/3/2023)
- FY 2021-2022 \$5,539,708 (5/3/2023)
- FY 2022-2023 \$1,945,500 (5/3/2023)*
 - Miss Katie/ARPA/IJA
- FY 2023-2024 \$9,120,600 (11/13/2024)
- Federal Channels Include
 - Oregon Inlet
 - Lockwood Folly Inlet
 - Carolina Beach Inlet
 - Hatteras Inlet
 - Bogue Inlet
 - Cape Lookout
 - Department of Environmental Quality



Shallow Draft Navigation Channel Dredging and Aquatic Weed Fund

- Revenues FY 24-25 **\$9,753,151** (as of 11/12/2024)
 - \$4,881,707 Fees from NCWRC Fund (boat tax)
 - \$5,460 Fees from fuel excise tax
 - \$532,589 NCGA session directed plus up's
 - \$4,333,395 Matching funds for Corps maintenance work
- Expenditures FY24-25: **\$6,005,017** (11/12/2024)
- Funds available for award: \$69,407,415.59 (11/12/2024)





Department of Environmental Quality

SDNF payment history State funds only

- Average revenues \$20M/year
- Larger contracts/projects past several years
 - FY 23/24 4 projects over \$20M total (State)
 - FY 24/25 3 projects over \$24M total (State)

		and the second se
State FY	YTD payments ^{1,2}	Notes
16/17	\$8,527,153.61	
17/18	\$7,021,604.96	
18/19	\$13,461,251.71	
19/20	\$14,050,546.98	Does not include \$15M dredge
20/21	\$14,444,863.63	
21/22	\$8,065,065.90	
22/23	\$15,516,317.20	
23/24	\$26,924,875.24	
24/25	\$6,005,017.14	As of 11/13/2024
Total	\$114,016,696.37	
¹ Includes federal projects		
² Doesn't include Aquatic weed or salaries		

Non-Federal Projects

- State financial support to various local government at the following locations:
 - Pine Knoll Shores Channels (Carteret County), multiple projects
 - Topsail Inlet (Pender County)
 - New River Inlet (Onslow County), multiple projects
 - Atlantic Beach Channels (Carteret County), multiple projects
 - Pelletier Creek (Carteret County)
 - Sunset Beach (Brunswick County)
 - Mason Inlet (New Hanover County), multiple projects
 - Spooner's Creek (Carteret County), multiple projects
 - Wainwright Slough (Carteret County)
 - Lake Lure (Rutherford County)
 - Whittaker Creek (Pamlico County)
 - Mason Inlet (New Hanover)
 - Oregon Inlet (Dare County)
 - Tubbs Inlet (Brunswick County)

Department of Environmental Quality



Dredged Material Management Plan

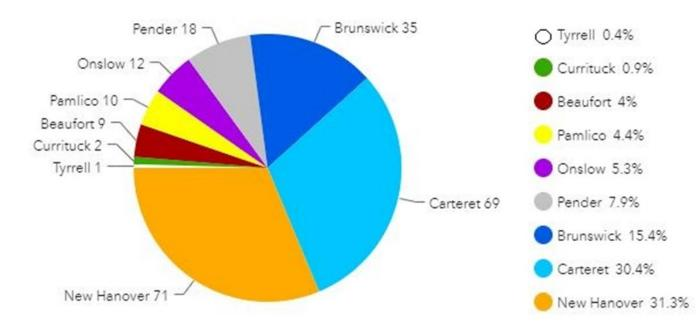
- Plan for remaining funds to be used to assess DMPF in a Planning Assistance to States partnership with USACE.
- Session Law 2019-241: funds allocated to coastal beach and dredging needs assessment may be used for a dredge material management plan to assess any nonfederal disposal area for dredged material in the State.



PAS Study Facility Results

- Identified 227 waterfront facilities

- Responses from 206 facilities (91% response rate)
- 62% of the marine facilities located in 2 Counties (Carteret, New Hanover)
- 77.5% of the marine facilities located in 3 Counties (Brunswick, Carteret, New Hanover)







Non-Federal DMPF Sites

-26 Existing Non-federal Placement Sites

- Extend across 35 individual parcels
 - 12 parcels owned by the State of North Carolina
 - 22 parcels are privately owned
 - 13 parcels are available for use
 - 5 parcels are not for public use
 - 1 federally owned parcel (MOTSU)
 - Located in 7 counties

County	# of Sites	Site Locations	
Brunswick	3	Southport, Bald Head Island	
Carteret	4	Bogue Sound, Brandt Island, Marsh Island, Harlowe Creek	
New Hanover	9	Fort Fisher, Carolina Beach Inlet, Masonboro Channel, Shinn Creek, Motts Channel, Mason's Inlet, Nixon Channel	
Onslow	6	Surf City, Sneads Ferry, New River, Bear Inlet	
Pamlico	1	Whittaker Creek	
Pender	3	Howards Creek, Topsail Creek, Surf City	
Tyrrell	1	Alligator River	





PAS Study Phase 2

 Goal (Phase 2): Assess the 20-year dredged material capacity needs and identify general environmental concerns associated with upland placement

Project Tasks

- Assess 20-year dredged material placement needs for 206 identified marine facilities
- Identify Counties which have the greatest placement need
- Map 70 to 75 potential non-federal placement sites not being utilized
- Outline general environmental requirements associated with dredge material placement (Material composition; Jurisdictional wetlands; Vegetation removal/management; Spillway and cribbing design/construction; Recommended facility size; Beneficial use of dredged material; Permitting requirements
- Summary report
- USACE is finalizing the draft report.



Coastal Storm Damage Mitigation

- § 143-215.73M. Coastal Storm Damage Mitigation Fund- Special revenue fund.
- (b) Uses of the Fund. Costs associated with beach nourishment, artificial dunes, and other projects to
 mitigate or remediate coastal storm damage to the ocean beaches and dune systems of the State.
- CSDM Funds: \$5 Million Carteret County (Bogue Banks)
- CSDM Funds \$18.5 M (Bogue Banks & Oak Island)
- HFDR Funds \$351,805 to coastal communities for surveys
- HFDR Funds \$133,500 for Dredge Material Management Plan
- HFDR Funds \$1.6 M to North Topsail, Surf City, Topsail Beach
- HFDR Funds \$11.5 M for CSDM projects in 10 coastal communities
- CSDM Funds- \$40M for 9 communities and Coastal Federation
- CSDM Funds- \$10.5M for FY23-24 for 7 communities
- CSDM Funds- \$10M for FY 24-25 Date TBD



Total to date: \$80,984,111

S.L. 2023-134 CSDM

- Dare County 4-Towns Beach Nourishment (Duck, Southern Shores, Kitty Hawk and Kill Devil Hills), \$7.53 million
- Ocean Isle Beach East End Dune Construction, \$1.019 million
- Topsail Island Vitex Eradication Project, \$690,060.50
- Town of Oak Island Dune Planting, \$440,000
- Town of Nags Head 2027 Nourishment Project Engineering Services, \$301,000
- Bogue Banks Beach Nourishment Phase 2, \$291,564
- Southern Hatteras Island Offshore Sand Assessment Study, \$250,000





- SDNF and Aquatic Weed/CSDM rulemaking
 - "Rules. The Department shall adopt rules to implement the grant programs authorized under subsection (b1) of this section."
 - Temp and Permanent
 - No Rule Review Committee review
 - No fiscal note
- Formalizing guidelines into rule.
- Temp Rules in affect Feb 2023
 - No public Comments
- Permanent Rules 15A NCAC 01T .0100
 - Effective June 1, 2024



15A NCAC 01T. 0100 Aquatic Weed


- Outlined application requirements
- Defined members of the NC Aquatic Weed Control Council
- Set application deadline of Oct 15





15A NCAC 01T. 0200 SDNF

- Removed USACE exemption language
- Outlines processes for federal and non-federal authorized channels
 - USACE work vs. local government
 - Signed invoices for payments
 - Local governments funds received prior to transfer to USACE





Topsail Inlet 2023-2024

15A NCAC 01T.0300 csdm

- Took guidelines and made permanent
- No major changes





S.L. 2021-180 FY 21-22 and FY 22-23

Name of Project

- (1) Princeville Flood Damage Reduction
- (2) Carolina Beach CSDM
- (3) Wilmington Harbor DA Maintenance
- (4) Kure Beach CSDM
- (5) Surf City/North Topsail Beach CSRM
- (6) Ocean Isle CSDM
- (7) WRD Grant Program–State & Local Projects
- (8) WRD Grant Program–EQIP Projects
- (9) Manteo Old House Channel, Sec. 204 (65/35)
- (10) Wrightsville Beach CSDM

TOTALS

• Matches \$220,526,000 in Federal Funds

FY 2021-2022	FY 2022-2023
\$5,197,500	\$5,197,500
\$4,750,000	\$1,083,333
\$3,663,642	\$7,334,000
\$4,889,423	\$825,641
\$14,537,000	\$14,537,000
\$494,599	\$1,534,615
\$2,750,000	\$1,500,000
\$2,000,000	\$2,750,000
\$2,700,000	_
\$3,487,500	\$469,471
\$44,469,664	\$35,231,560



FY 23-24 and 24-25

WRDG CI projects

HB 529

 Cape Fear River Basin Flood Mitigation Feasibility Study 	9
Carolina Beach CSDR	9
 Holden Beach CSDR Feasibility 	9

- Ocean Isle CSDM
- State/Local
- EQIP
- Dan River Water Supply
- Planning Assistance to States

\$1.5M \$911,667 \$750,000 \$27,784 \$3M/\$3M \$2M/\$2M \$107,667 \$5,387




DEQ Staff Updates

- Secretary
 - Mary Penny Kelley
- Legislative Liaison
 - Emma Hennen



QUESTIONS?

Kevin Hart 919-707-3607 <u>Kevin.hart@deq.nc.gov</u>



Department of Environmental Quality/Division of Water Resources